











SPECIAL THANKS TO THE CITY OF DELRAY BEACH **NEIGHBORHOOD AND COMMUNITY** SERVICES DEPARTMENT FOR THE

KEEP PALM BEACH COUNTY BEAUTIFUL GRANT,

WHICH FUNDED THE LANDSCAPING FOR THE HISTORIC MARKERS



DELRAY BEACH IS A PRESERVE AMERICA COMMUNITY



FOR MORE INFORMATION ON DELRAY BEACH'S HISTORIC PRESERVATION PROGRAM PLEASE CONTACT:

> HISTORIC PRESERVATION DIVISION 100 NW 1ST AVENUE DELRAY BEACH, FLORIDA 33444 561-243-7040 PZMAIL@MYDELRAYBEACH.COM

HISTORIC DISTRICT MARKERS




OLD SCHOOL SQUARE HISTORIC DISTRICT MARKERS













DELRAY BEACH HISTORICAL MARKERS





The Florida Historical Marker Program is one of the State of Florida, Division of Historical Re-

sources' most popular and visible public history

DEL-IDA PARK HISTORIC DISTRICT **MARKERS**


NASSAU PARK HISTORIC DISTRICT **MARKERS**





programs. Delray Beach is proud to be home to many Florida Historical Markers. The program is designed to raise public awareness of Florida's rich cultural history and to enhance the enjoyment of our historic sites by citizens and tourists. These markers allow us to tell the stories of the places and people who created the Florida that we all enjoy today, by identifying the churches, schools, archaeological sites, and homes that represent our past. In Delray Beach the Markers are further enhanced by landscaping provided through a grant awarded to the City through Keep Palm Beach County Beautiful.





MARINA HISTORIC DISTRICT

ATLANTIC AVENUE CROSSING Allastic Avenues creating six on Berida East Goal Casal Gow the Intracacastal waterway) shaped a burden Dustines on the casy interpret of Dustry Beach. Civil seglines burden Dustines on the casy interpret of Dustry Beach. Civil seglines burden Dustroes on the casy interpret of Dustry Beach. See the last 1905. showing the laws and all street became the case of the control of the basel. In late 1905, showing the laws and all street became the control of the case of the control of the case of t


11. ATLANTIC AVENUE CROSSING



12. DELRAY BEACH HOTEL



13. CASON COTTAGE



14. NORTH OCEAN BOULEVARD


CITY OF DELRAY BEACH HISTORICAL MARKER MAP



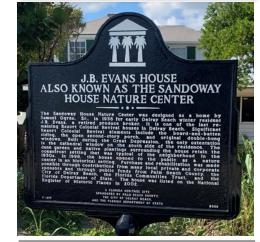
FLORIDA EAST COAST
RAILWAY STATION

This 40° freight accions as the provide file of railroad of the control of

15. FLORIDA EAST COAST RAILWAY STATION



16. FIRST PRESBYTERIAN CHURCH



17. J.B. EVANS HOUSE SANDOWAY HOUSE & NATURE CENTER



18. DELRAY WRECK

*Disclaimer: Some markers may be missing in the field and are in process of being replaced.